

MONA OFFSHORE WIND PROJECT

Environmental Statement

Volume 6, Annex 8.6: Seascape visualisations

Part 7 (Figures 47- 56)





MONA OFFSHORE WIND PROJECT

Document status					
Version	Purpose of document	Authored by	Reviewed by	Approved by	Review date
F01	Application	RPS	Mona Offshore Wind Ltd	Mona Offshore Wind Ltd	Feb 2024
Prepared by:		Prepared for	r:		
RPS		Mona Offshore Wind Limited.			

Document Reference: F6.8.6



Figures

- Figure 47: Viewpoint 3: Mynydd Eilian (90° Cumulative Wirelines Views North and East)
- Figure 48: Viewpoint 6: Carnedd Llewelyn, Eryri (Snowdonia) National Park (90° Cumulative Wirelines -

Views North and East)

- Figure 49: Viewpoint 7: Great Ormes Head, Llandudno (90° Cumulative Wirelines Views North and East)
- Figure 50: Viewpoint 10: Graig Fawr, Clwydian Range and Dee Valley AONB (90° Cumulative Wirelines -

Views West and North)

Figure 51: Viewpoint 11: Moel y Parc, Clwydian Range and Dee Valley AONB (90° Cumulative Wirelines -

Views West and North)

- Figure 52.1: Viewpoint 15: Blackpool North Pier (90° Cumulative Wirelines Views South and West)
- Figure 52.2: Viewpoint 15: Blackpool North Pier (90° Cumulative Wirelines View North)
- Figure 53: Viewpoint 17: Buck Barrow, Lake District NP (90° Cumulative Wirelines Views South and

West)

Figure 54: Viewpoint 18: Herring Tower Trig Point, Langness Peninsula, Isle of Man (90° Cumulative

Wirelines - Views East and South)

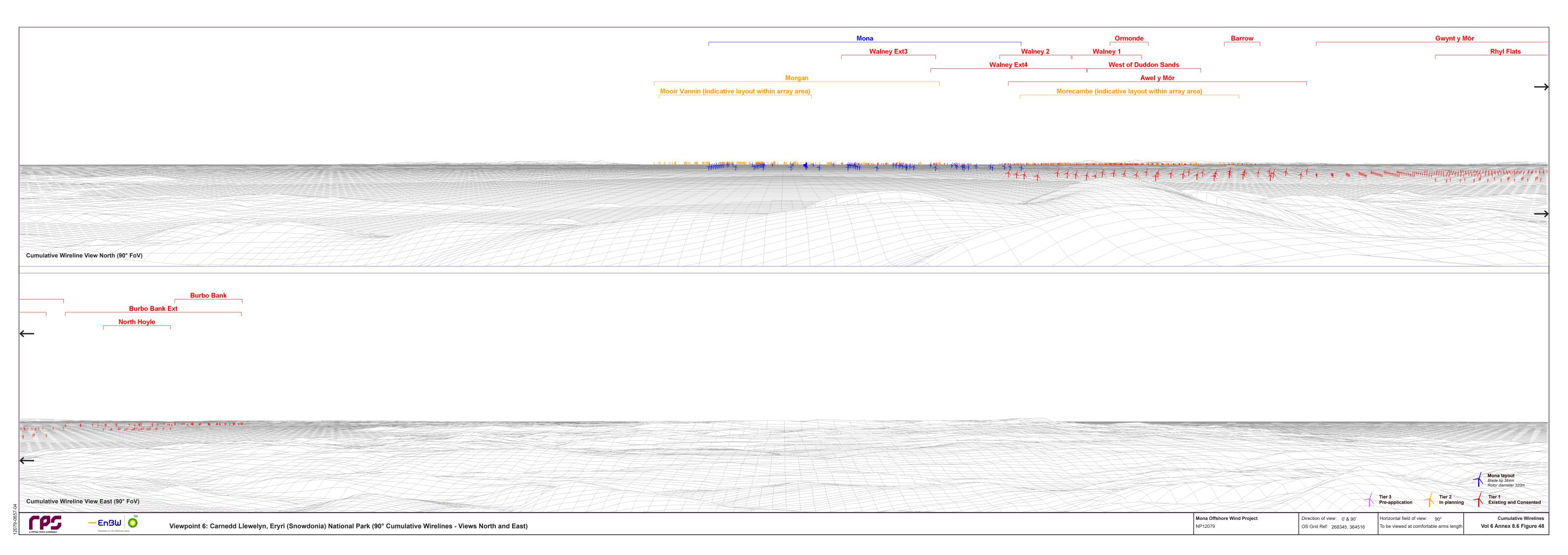
Figure 55: Viewpoint 19: Panoramic Viewpoint at Arch Southwest of Douglas Head, Isle of Man (90°

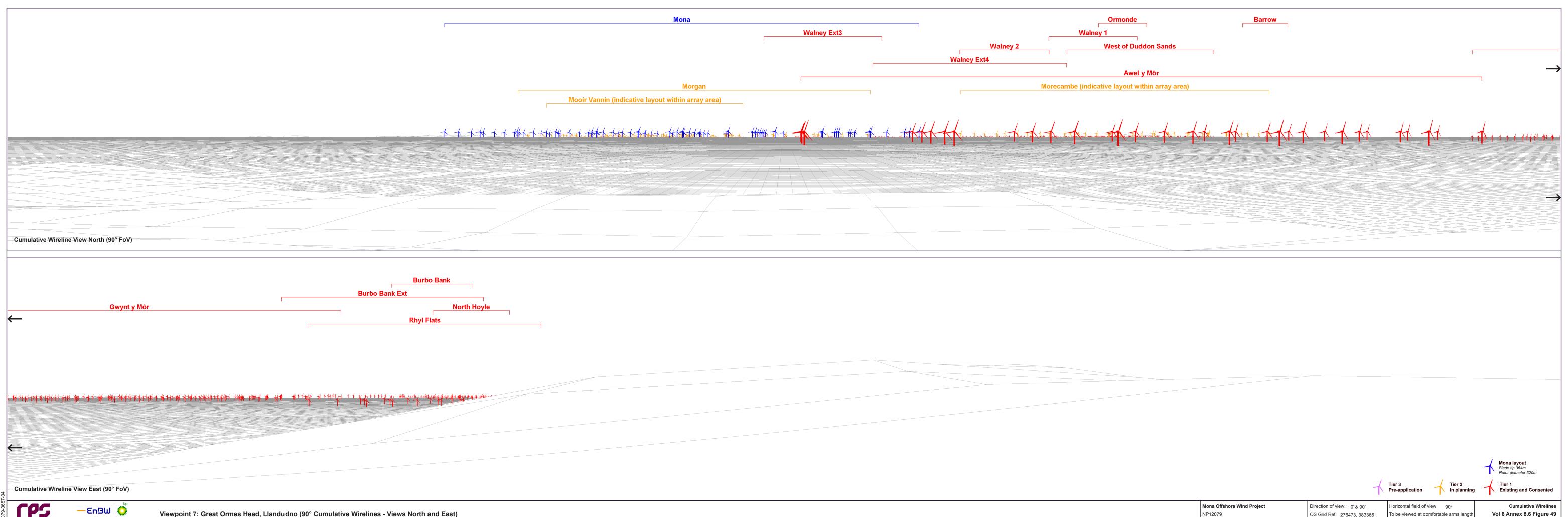
Cumulative Wirelines - Views East and South)

Figure 56: Viewpoint 28: Penmon Point, Isle of Anglesey AONB (90° Cumulative Wirelines - Views North

and East)

Mona Walney Ext3 Mooir Vannin (indicative layout within array area) constitution of the text of the text to the text to the text to the text of th **Cumulative Wireline View North (90° FoV)** Rhyl Flats Awel y Môr (indicative layout within array area) the the theretake with a the Mona layout
Blade tip 364m
Rotor diameter 320m Tier 1
Existing and Consented Cumulative Wireline View East (90° FoV) Mona Offshore Wind Project Horizontal field of view: 90° **Cumulative Wirelines** Direction of view: 0° & 90° —EnBW 🜼 Viewpoint 3: Mynydd Eilian (90° Cumulative Wirelines - Views North and East) NP12079 OS Grid Ref: 247288, 391724 To be viewed at comfortable arms length Vol 6 Annex 8.6 Figure 47





Vol 6 Annex 8.6 Figure 49

			Rhyl Flats			
					Awel y Môr	
			I			_
			## ##### * * * * * * * * * * * * * * *	 	1 11 11	1
Cumulative Wireline View West (90° FoV)						
Mona	Ormonde	Barrow	Port of Ports E 4		Burbo Bank	
Gwynt y Môr North Ho	yle		Burbo Bank Ext			
Walney Ext3 Morgan Walney Ext3						
Morecambe (indicative layout within a	ray area)					
Mooir Vannin (indicative layout within array area) The part of th	to a total at the fifty and to the total an animately for fine an anima a second and an animal and animal animal and animal animal and animal		↑ <u> </u>	* * * * * * * * * * * * * * * * * * *	+ + + +	
						Mona layout Blade tip 364m Rotor diameter 320m
Cumulative Wireline View North (90° FoV)				Tier 3 Pre-applica	tion Tier 2	Tier 1 Existing and Consented
FFS —En∃₩ Viewpoint 10: Graig Fawr, Clwydian Range and Dee Valley National Landscape (90° Cumulative Wirelines - Views West and North)			Mona Offshore Wind Project Dir NP12079 OS		ield of view: 900 d at comfortable arms length	Cumulative Wirelines Vol 6 Annex 8.6 Figure 50

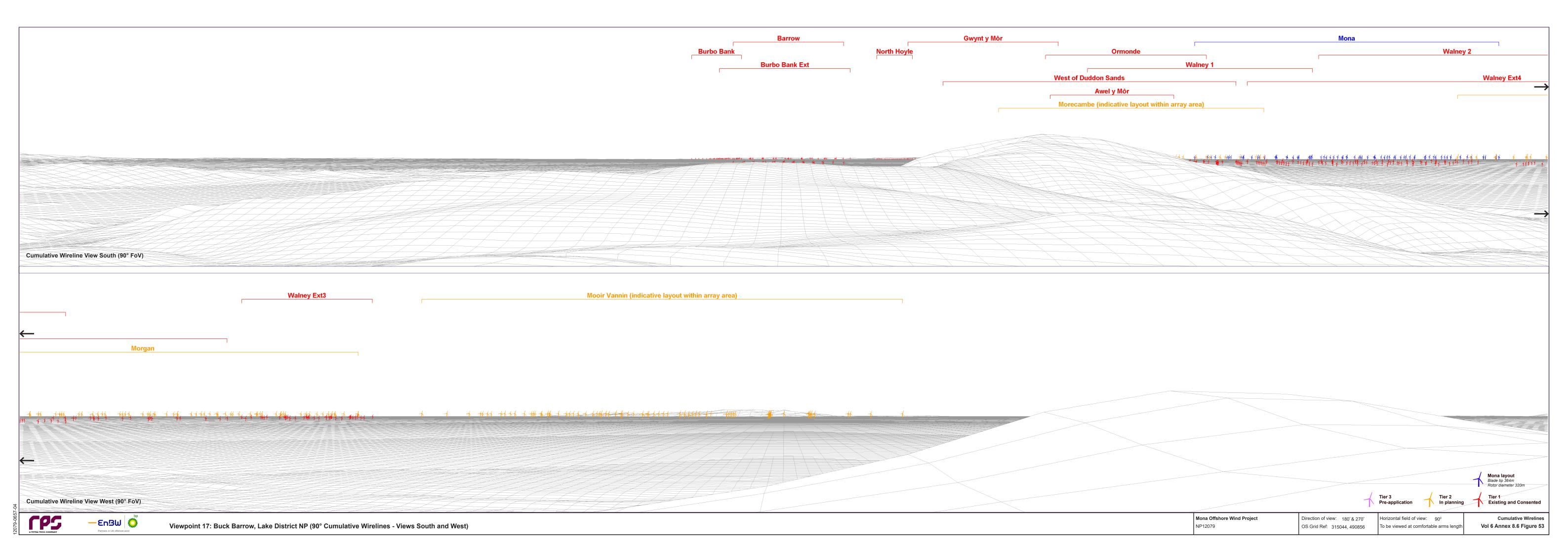
	Rhyl Flats
	Aw
Cumulative Wireline View West (90° FoV)	
Mona Barrow	Burbo Bank
	bo Bank Ext
y Môr Walney Ext3 Walney 1	
Morgan Walney 2	
Waster Foundation	
West of Duddon Sands Morecambe (indicative layout within array area)	
Mooir Vannin (indicative layout within array area)	
* THE	 +
	Mona layout Blade tip 364m Rotor diameter 320m
	∫ Tier 3
Cumulative Wireline View North (90° FoV)	
TPS -EnBW Viewpoint 11: Moel y Parc, Clwydian Range and Dee Valley National Landscape (90° Cumulative Wirelines - Views West and North)	Mona Offshore Wind ProjectDirection of view: 270° & 0°Horizontal field of view: 90°Cumulative WirelinesNP12079OS Grid Ref: 311788, 370075To be viewed at comfortable arms lengthVol 6 Annex 8.6 Figure 51

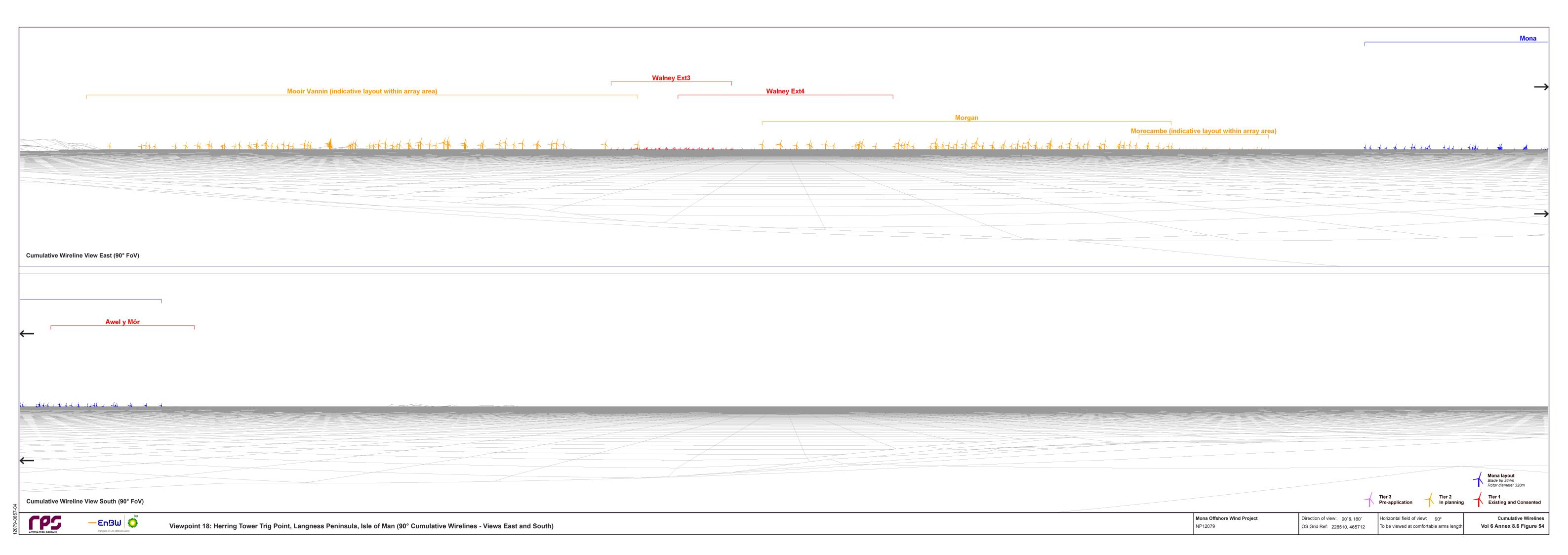
Gwynt y Môr Burbo Bank **Burbo Bank Ext** Cumulative Wireline View South (90° FoV) Morecambe (indicative layout within array area) Walney Ext4 West of Duddon Sands Mooir Vannin (indicative layout within array area) Mona layout
Blade tip 364m
Rotor diameter 320m Tier 1
Existing and Consented Tier 3 Pre-application Cumulative Wireline View West (90° FoV) Mona Offshore Wind Project **Cumulative Wirelines** Direction of view: 180° & 270° Horizontal field of view: 900 —EnBW | 🌼 Viewpoint 15: Blackpool North Pier (90° Cumulative Wirelines - Views South and West) NP12079 Vol 6 Annex 8.6 Figure 52.1 OS Grid Ref: 276473, 383366 To be viewed at comfortable arms length

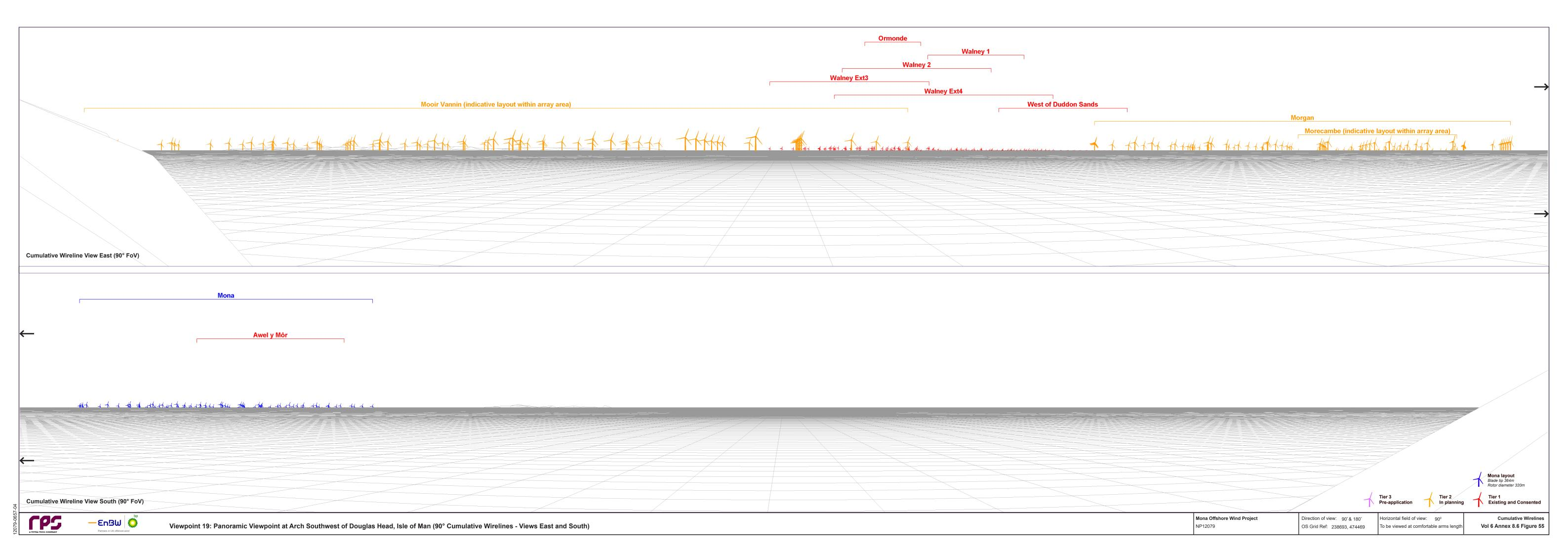
Cumulative Wireline View North (90° FoV) Tier 3
Pre-application Cumulative Wireline View West (90° FoV) Direction of view: 0° Mona Offshore Wind Project Horizontal field of view: 900











Mona Morecambe (indicative layout within array area) Cumulative Wireline View North (90° FoV) Cumulative Wireline View East (90° FoV) Mona Offshore Wind Project **Cumulative Wirelines** Direction of view: 0° & 90° Horizontal field of view: 90° Viewpoint 28: Penmon Point, Isle of Anglesey National Landscape (90° Cumulative Wirelines - Views North and East) To be viewed at comfortable arms length